

Statistics from Calendar Year 2013 January 2014

Dover At A Glance

Dover, founded in 1623, is the oldest continuous settlement in New Hampshire and the seventh oldest in the United States. The permanent settlement occurred in what is now the Dover Neck area.

Initially, Dover was an independent colony named Northam. In 1692 Northam became part of the Massachusetts Bay Colony. The original township of Dover included the present towns of Dover, Durham, Lee, Madbury, Somersworth, Rollinsford, and parts of Newmarket, Newington, and Greenland.

Dover has always used the Cochecho and Bellamy Rivers to its economic advantage. The first use of the water power of the Cochecho River was in 1642, when a sawmill was built. In the 1700s Dover had an extensive shipbuilding industry. By 1830, the city had become a leading manufacturer of cotton goods in the country, using the river to power several mills. Later in the nineteenth century, a brick industry flourished and shoe manufacturing developed in the 1900's.

Between 2000 and 2010, Dover was the fastest growing community in New Hamp-

Full List Near You Housing Financial Quality of Life 90. DOVET, NH Vote for this form as fan færorde: | Description | Properties | P

Dover in the fall

shire, gaining over 3,000 residents and moving from the 7th most populous community to 5th most. This growth has been driven by, and reflective, of the changes that have occurred in Dover over the past 15 years, including the development of the Downeaster train service through Dover, the coming of the Children's Museum of New Hampshire, and the economic growth of Liberty Mutual, Measured Progress and Wentworth Douglass Hospital.

What's Inside:

This community profile will walk you through Dover's population growth, introduce you to Dover's demographics, such as:

- Vital Records
- Housing Starts and Ages
- Vehicle Registrations

Income

Also included is climate information, and general geographic information about Dover and south eastern New Hampshire.

Finally, you will find information about Dover's economic health and municipal operations.

Our Mission:

To provide affordable, high quality municipal services and responsive accessible local governance ensuring all persons the opportunity to enjoy contributing to and being part of the Dover community

Contents:

GEOC	GRAPHY	2
PEOPL	.E	3
/ITAL	STATISTICS	4
RANS	SPORTATION	4
BUILDI	ng/Housing	5
CULTU	JRAL/SOCIAL	6
ECRE	ATION	7
CON	OMIC	8
MUNI	CIPAL	9
AND	USE MAP	10
DEVEL	OPMENT MAP	11

Geographic Location



Dover's location in New Hampshire, and Strafford County

	Longitude (W)	Latitude (N)
Eastern	70° 49' 16"	43° 11' 40"
Western	70° 57' 40"	43° 12' 56"
Northern	70° 55' 30"	43° 15' 5"
Southern	70° 49' 38"	43° 7' 9"
Center	70° 52' 43"	43° 11' 28"
Altitude		
Max (301')	70° 55' 34"	43° 13' 50"
Min (0')	70° 49' 38"	43° 7' 9"

Area (in acres)

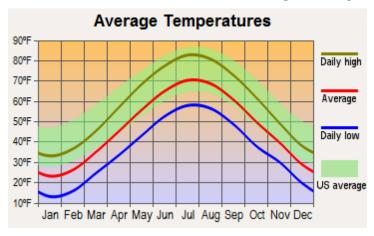
Land	17,087	
Commercial		388.7
Industrial		993.2
Institutional		318
Misc		413.2
Residential		5,356.2
Vacant		9,627.6
Watercourses	1,500	
Totals	18,587	

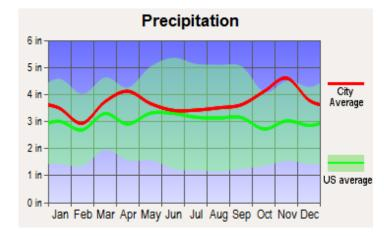
The City of Dover is the county seat for Strafford County, which lies in southeastern New Hampshire, bordering the state of Maine. Dover is bisected by the Spaulding Turnpike (NH Route 16) which connects northern New Hampshire and the Seacoast region. Additionally, NH and US Routes 4 travel through Dover, as do Routes 155, 108 and 9.

Bisecting the City is the Cochecho River. Along the eastern border with Maine, runs the Piscataqua River, and along the western side of the City is the Bellamy River. The Cochecho River empties into the Piscataqua River, which flows to the Atlantic. The Bellamy empties into Great Bay, which empties into the Piscataqua River.

Dover is nestled between the mountains and the ocean. The community is close to the University of New Hampshire and the Pease International Tradeport. The city is a short drive to the Port of New Hampshire, the state's only deep water port, scene to industrial barges escorted by tugs, importing and exporting goods to and from the Granite State. Dover is a quick commute to the metropolitan area of Boston, and less than an hours drive to Boston's Logan International Airport and Manchester Boston Regional Airport. In addition the Amtrak Downeaster stops in Dover.

Average Temperature, and Rainfall

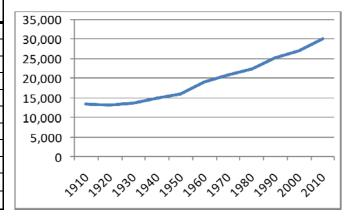




Statistics from Calendar Year 2013

Population

		Change from Pr	eceding Census
	Population	Number	Percentage
1910	13,247	N/A	N/A
1920	13,029	-218	-1.6%
1930	13,573	544	4.2%
1940	14,990	1,41 <i>7</i>	10.4%
1950	15,874	884	5.9%
1960	19,131	3,257	20.5%
1970	20,850	1,719	9.0%
1980	22,377	1,527	7.3%
1990	25,042	2,665	11.9%
2000	26,884	1,842	7.4%
2010	29,987	3,103	11.5%

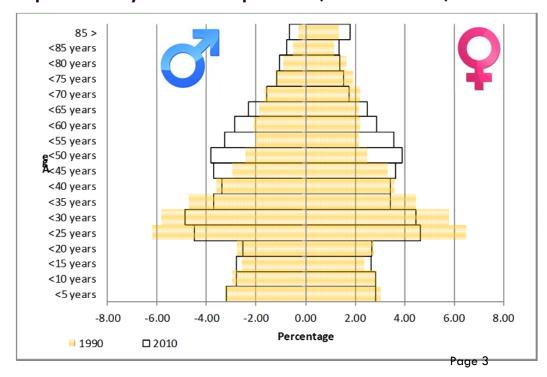


Diversity

		Wh	ite	Afric Amer	-	Ameri Indian Alasi Nativ	and ka	Asi	an	Nati Hawai Other F Islan	ian & Pacific	Some Ra		Hispan Latino (c	of any
Total															
Pop	Total*	#	%	#	%	#	%	#	%	#	%	#	%	#	%
29,987	29,307	27,155	92.7	521	1.8	59	0.2	1,371	4.7	14	0.05	1 <i>87</i>	0.6	660	2.3

^{*} based upon census responses

Population Pyramid Comparison (1990 & 2010)



"DOVER ADDED

3,103 RESIDENTS

BETWEEN 2000

AND 2010,

GROWING THE

FASTEST OF ANY

COMMUNITY IN

NH."



Vital Statistics

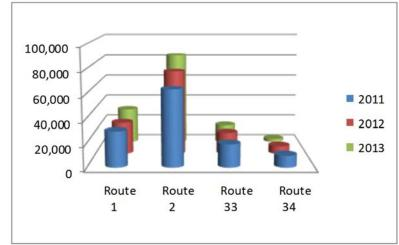
Motor Vehicle Registrations

	Births	Deaths	Marriage Licenses
2011	158	274	202
2012	168	257	214
2013	121	274	310

	Vehicles Registered
2011	29,280
2012	30,486
2013	30,758

COAST Ridership (CY 2011: 2013)



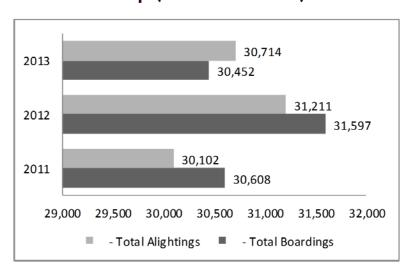


Dover is served by two main regional transportation systems, Amtrack's Downeaster service, and the Cooperative Alliance for Seacoast Transpiration (COAST).

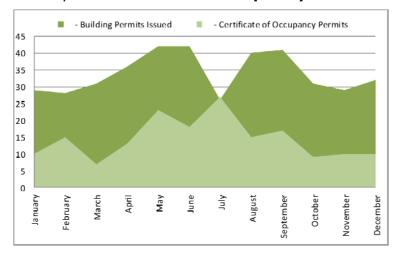
The Downeaster service runs between Boston, Ma and Brunswick Me, and stops in Dover seven times daily.

COAST runs multiple intercity bus routes throughout the Portsmouth/Dover/Rochester area, with a main junction point at the Dover Transportation Center.

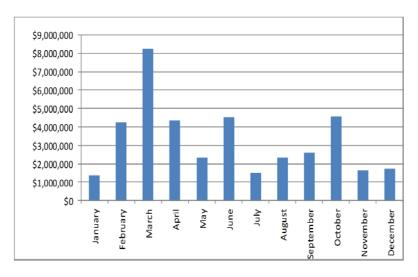
Downeaster Ridership (CY 2011: 2013)



Building Permits/Certificates of Occupancy:

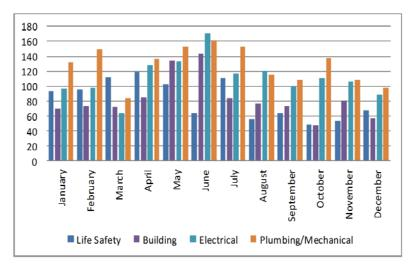


Monthly Total Construction Value:



Number Built Age of Homes 1600-1699 3 1700-1799 73 1800-1899 944 1900-1950 1576 1951-1955 442 1956-1960 767 1961-1965 426 158 1966-1970 1971-1975 372 1976-1980 380 1981-1985 578 1986-1990 821 1991-1995 278 1996-2000 558 2001-2005 792 2006-2010 349 2011-2015 189

Monthly Inspections by Type:



AN AVERAGE OF

87 BURN PERMITS

WERE ISSUED, A

MONTH, IN 2013

TO DOVER

RESIDENTS, A

DECREASE FROM

91 IN 2012.



Dover is served by:

- three public elementary schools,
- one public middle school
- one public high school.

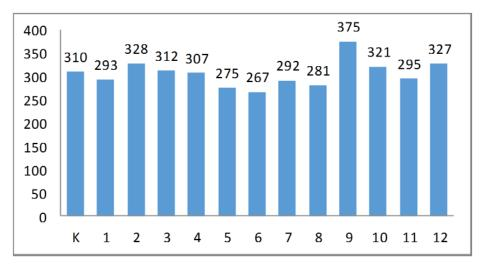
Dover High is host to a regional Career Technical Center, offering hands on training in various trades, and in 2005 it was named a New Hampshire School of Excellence.

Additionally, there are two private high schools, a private elementary school and a charter high school.

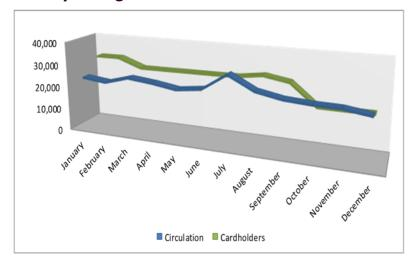
"AN AVERAGE

OF **606** PEOPLE A DAY VISISTED THE LIBRARY, WHICH WAS OPEN AN AVERAGE OF **25** DAYS A MONTH, IN 2013"

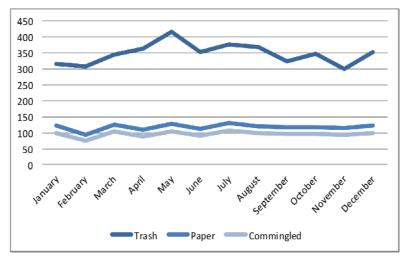
Public Educational Enrollment School Year 2013-14



Library Usage:



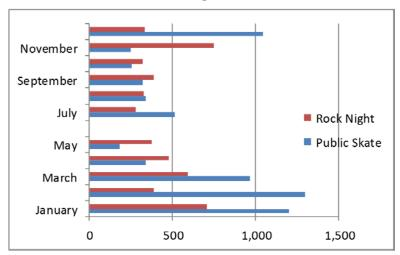
Curbside Solid Waste/Recycling Tons Collected:



Page 6

Statistics from Calendar Year 2013

Dover Ice Arena Usage:

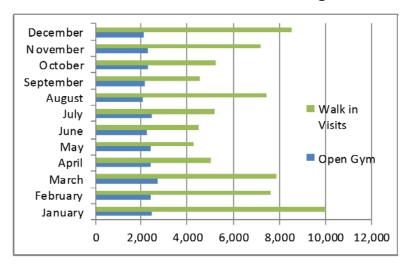


Senior Center Usage

	2011	2012	2013
Memberships	489	513	556
Participants on Trips	782	868	879
Daily Game/Class Participants	9,056	10,218	11,070
Walk ins, no particular activity	8,428	11,009	12,275
Total Number of Visitors	19,504	25,267	27,873

	Walk In Visitors				
	Arena	Indoor Pool			
January	33,213	6,213			
February	27,399	7,834			
March	18,149	8,237			
April	14,983	7,267			
May	8,860	6,872			
June	7,448	6,452			
July	11,747	7,823			
August	13,267	2,823			
September	15,249	6,678			
October	23,570	9,245			
November	24,998	7,625			
December	27,523	8,145			

McConnell Center Recreation Usage:





Unemployment Percentage Rates:

EMPLOYMENT & WAGES		
Annual Average	2001	2011
Covered Employment		
Goods Producing Industrie	es	
Average Employment	2,858	1.318

Average Weekly Wage \$779 \$1,374

Service Providing Industries

Average Employment 10,425 13,491 Average Weekly Wage \$599 \$995

Total Private Industry

Average Employment 13,283 14,809 Average Weekly Wage \$638 \$1,029

Government (Federal, State, and Local)

Average Employment 1,789 1,777

Average Weekly Wage \$589 \$756

Total, Private plus Government

Average Employment 15,072 16,586 Average Weekly Wage \$632 \$999

Junary New Hampshire October October

Welfare Usage (CY 2011: 2013)

	2011	2012	2013
Number of Contacts (walk-ins only)	6,227	6,143	5,451
# of Cases Assisted	1,860	1,927	1,664
Case Expenditures	\$570,829	\$630,1 <i>57</i>	\$563,385

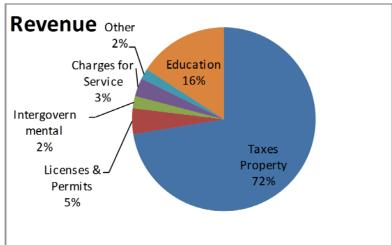
Labor Force (Annual Average)

	2001	2011
Civilian Labor Force	16,159	18,149
Employed	15,684	17,319
Unemployed	475	830

Annual Income (Adjusted for Inflation)

Per capita income	\$31 , 795
Median family income	\$80,994
Median household income	\$57,083
Median Earnings, full-time, year- round workers	
Male	\$52,604
Female	\$37,754
Families below the poverty level	6.70%

Municipal Budget FY14



Expenses		
		Personal
		Services
		25% Purchased
		_ Services
	Education	4%
	53%	
	3370	Supplies
		3% Other_Capital
		Debt Service 1% Outlay

Debt Service 1%

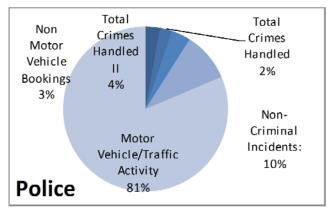
12%

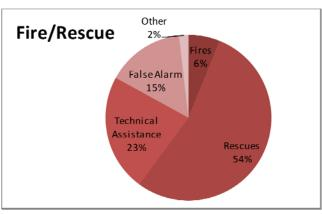
2%

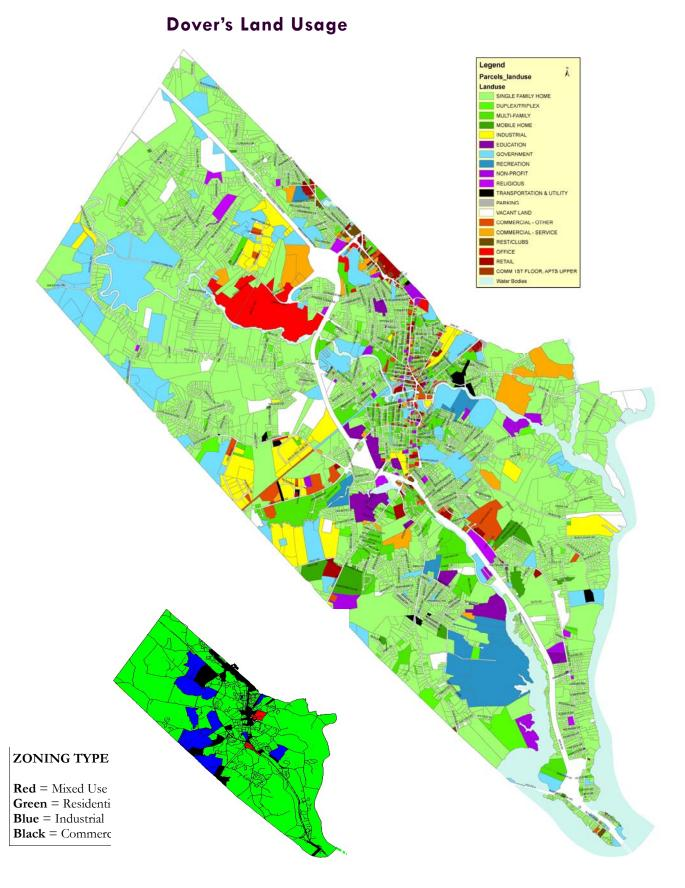
	FY12	FY13	FY14
Tax Rate	\$25.12	\$25.52	\$25.97
Water Rate	\$3.97	\$4.36	\$4.69
Sewer Rate	\$5.43	\$5.78	\$6.53

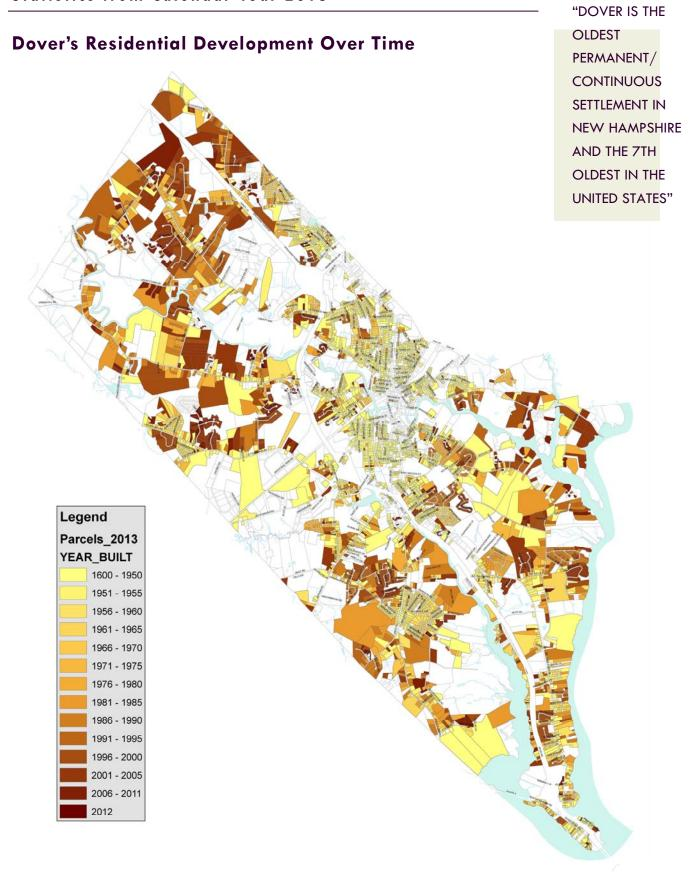
# of Full Time Equivalent Employees:			
Department			
Community Services	65		
Executive	8		
Finance	21		
Fire & Rescue	60		
Library	13		
Planning	6		
Police	77		
Public Welfare	3		
Recreation	31		
Total	283		

Public Safety Service Call Areas: CY 2013









A COMMUNITY PROFILE

Prepared By:

Department of Planning and Community Development Municipal Building 288 Central Avenue Dover, NH 03820

Phone: 603-516-6008 c.parker@dover.nh.gov www.dover.nh.gov

Dover's Strategic Priorities: Dover's Focus Areas:

- Obtain a financially-and environmentally- reasonable permit for the wastewater treatment plant
- Increase non-property-tax revenue sources and control expenses
- Enhance communication to all stakeholders to engender public trust
- Foster Economic Development

- Public Education
- Economic Development
- Public Safety
- Public Infrastructure
- Fiscal Stewardship



Dover's Core Values:

Customer-Focused Service – We engage our customers, with a focus on listening to and supporting their needs, anticipating and delivering high quality services and ensuring their satisfaction.

Integrity – We conduct ourselves at all times in a manner that is ethical, legal and professional, with the highest degree of honesty, respect and fairness.

Innovation – We develop creative solutions and share leading practices that enhance the value of services provided for our customers.

Accountability – We promote openness and transparency in our operations ensuring that we are accountable for our actions at all times.

Stewardship – We serve as trusted stewards of the public's financial, environmental, social and physical resources always seeking to responsibly utilize, conserve and sustain for current and future generations.

Dover Has:

30,168 People

28.87 square miles of land

50 miles of river frontage

An average elevation of 80'

6 Wards

Avg # of residents per ward: 5,000

Over 900 fire hydrants

Over 130 miles of public streets

Over 70 acres of parkland

Three elementary schools, one middle school, one high school

Services: Full emergency services (police, fire and ambulance); city water and sewer; public and private solid waste disposal; a recycling program; electricity and natural gas through utilities.

