

Ordinance Number: Ordinance Title: Chapter: **O** – yyyy.mm.dd -Updating the Dover Zoning Ordinance 170

The City of Dover Ordains:

### 1. PURPOSE

The purpose of this ordinance is to amend Chapter 170 of the Code of the City of Dover, entitled Zoning, by updating the Code to reflect changes in the community and in land use regulations.

# 2. AMENDMENT

Chapter 170 of the Code of the City of Dover, entitled Zoning, is hereby amended by revising Chapter 170-6.B., "Word Usage and Definitions", by adding the following definition to the ordinance, which is to read as follows:

"COMMUNITY RESIDENCE means an establishment qualified for certification or licensure by the State of New Hampshire which provides resident services to individuals with a developmental disability or an acquired brain disorder. This use shall be permitted by right in all zoning districts."

### 3. AMENDMENT

Chapter 170 of the Code of the City of Dover, entitled Zoning, is hereby amended by revising Chapter 170-6.B., "Word Usage and Definitions", by revising the definition below to read as follows:

"OPEN SPACE means land that is not built upon or substantially altered by human activity, including open fields, such as meadows and farmland, and forest as well as undeveloped shorelands and water bodies. No more than 35% of any required open space may be comprised of any protected overlay zone such as wetlands, buffers to wetlands, steep slopes, or no-cut/ no-disturb buffers."

#### 4. AMENDMENT


Chapter 170 of the Code of the City of Dover, entitled Zoning, is hereby amended by revising Chapter 170-6.B., "Word Usage and Definitions", by adding the following definition to the ordinance, which is to read as follows:

"ELECTRIC VEHICLE ("EV") READINESS means having installed electrical conduit and stubouts to accommodate the power requirements of industry-standard EV chargers for future installation."

#### 5. AMENDMENT

Chapter 170 of the Code of the City of Dover, entitled Zoning, is hereby amended by revising Chapter 170-6.B., "Word Usage and Definitions", by adding the following definition to the ordinance, which is to read as follows:

"SOLAR READINESS pursuant to a structure means that the structure in question is proven to be physically capable of supporting the industry standards for nominal loads of a roof-mounted solar array in proportion with the size and use of the structure, including electrical conduit access from the service panel to the future array location."



Ordinance Number: Ordinance Title: Chapter: **O** – yyyy.mm.dd -Updating the Dover Zoning Ordinance 170

# 6. AMENDMENT

Chapter 170 of the Code of the City of Dover, entitled Zoning, is hereby amended by revising Chapter 170-6.B., "Word Usage and Definitions", by adding the following definition to the ordinance, which is to read as follows:

"GRAND OPENING SIGN means any temporary sign, to include banner-type signs, which is installed prior to the initial opening of a new business. Such signs shall not exceed twenty-four (24) sf. in total and shall be installed for a period not to exceed two (2) weeks."

### 7. AMENDMENT

Chapter 170 of the Code of the City of Dover, entitled Zoning, is hereby amended by revising Chapter 170-6.B., "Word Usage and Definitions", by revising the definition of Accessory Dwelling Unit to read as follows:

"ACCESSORY DWELLING UNIT means a secondary dwelling unit attached and subordinate to a SINGLE-FAMILY DWELLING or constructed within a detached garage structure that is accessory and subordinate to a single-family dwelling. See § 170-24 for the accessory dwelling unit regulations."

### 8. AMENDMENT

Chapter 170 of the Code of the City of Dover, entitled Zoning, is hereby amended by revising Chapter 170-12.A., "Applicability of Tables of Use and Dimensional Regulations by District", by revising the Conditional Use Permit criteria for the Education Institution, Post Secondary use in the Innovative Technology (IT) District, to read as follows:

- "A. The school is a trade/vocational/career technical school
- B. The school is accredited by has active licensure through the State of New Hampshire, or equivalent"

#### 9. AMENDMENT

Chapter 170 of the Code of the City of Dover, entitled Zoning, is hereby amended by revising Chapter 170-12.B., "Applicability of Tables of Use and Dimensional Regulations by District", by revising the Signage Table in the Central Business - General (CBD-G) District, to specify the maximum number of signs intends to refer to signs per tenancy, not per lot, which is to read as follows:

Sign Size & Quantity	
Total signs permitted	2 [per tenancy, and is for lot (excluding development identification SIGNS)]

#### 10. AMENDMENT

Chapter 170 of the Code of the City of Dover, entitled Zoning, is hereby amended by revising Chapter 170-12.B., "Applicability of Tables of Use and Dimensional Regulations by District", by revising the Signage Table in the Central Business Mixed Use (CBD-M) District, to specify the maximum number of signs intends to refer to signs per tenancy, not per lot, which is to read as follows:



Ordinance Number: Ordinance Title: Chapter:

O-yyyy.mm.dd-Updating the Dover Zoning Ordinance 170

CITY OF DOVER

Sign Size & Quantity	
Total signs permitted	2 [per tenancy, and is for lot (excluding development identification SIGNS)]

# **11. AMENDMENT**

Chapter 170 of the Code of the City of Dover, entitled Zoning, is hereby amended by revising Chapter 170-12.B., "Applicability of Tables of Use and Dimensional Regulations by District", by revising the Signage Table in the Central Business Residential (CBD-R) District, to specify the maximum number of signs intends to refer to signs per tenancy, not per lot, which is to read as follows:

Sign Size & Quantity	
Total signs permitted	1 [per tenancy, and is for lot (excluding development identification SIGNS)]

# **12. AMENDMENT**

Chapter 170 of the Code of the City of Dover, entitled Zoning, is hereby amended by revising Chapter 170-12.B., "Applicability of Tables of Use and Dimensional Regulations by District", by revising the Signage Table in the Central Business Transit Oriented Development (CBD-TOD) District, to specify the maximum number of signs intends to refer to signs per tenancy, not per lot, which is to read as follows:

Sign Size & Quantity	
Total signs permitted	2 [per tenancy, and is for lot (excluding development identification SIGNS)]

# **13. AMENDMENT**

Chapter 170 of the Code of the City of Dover, entitled Zoning, is hereby amended by revising Chapter 170-12.A., "Applicability of Tables of Use and Dimensional Regulations by District", by adding "Manufactured Home" to the list of approved uses within the Medium Density Residential (R-12) District.


# **14. AMENDMENT**

Chapter 170 of the Code of the City of Dover, entitled Zoning, is hereby amended by revising Chapter 170-12.A., "Applicability of Tables of Use and Dimensional Regulations by District", by adding "Manufactured Home" to the list of approved uses within the Rural Density Residential (R-20) District.

#### **15. AMENDMENT**

Chapter 170 of the Code of the City of Dover, entitled Zoning, is hereby amended by revising Chapter 170-12.A., "Applicability of Tables of Use and Dimensional Regulations by District", by

Document Created by:	Planning Department	Zoning amendments PB 3.11. 2025
Document Posted on:	XX-XX-2025	Page 3 of 14



Ordinance Number: Ordinance Title: Chapter: **O** – yyyy.mm.dd -Updating the Dover Zoning Ordinance 170

adding "<u>Manufactured Home</u>" to the list of approved uses within the Rural Density Residential (R-40) District.

### 16. AMENDMENT

Chapter 170 of the Code of the City of Dover, entitled Zoning, is hereby amended by revising Chapter 170-12.A., "Applicability of Tables of Use and Dimensional Regulations by District", by adding "<u>Manufactured Home</u>" to the list of approved uses within the Urban Density Multi Residential (RM-U) District.

### 17. AMENDMENT

Chapter 170 of the Code of the City of Dover, entitled Zoning, is hereby amended by revising Chapter 170-12.A., "Applicability of Tables of Use and Dimensional Regulations by District", by adding "<u>Personal Services</u>" to the list of approved uses within the Urban Density Multi Residential (RM-U) District.

#### 18. AMENDMENT

Chapter 170 of the Code of the City of Dover, entitled Zoning, is hereby amended by revising Chapter 170-12.A., "Applicability of Tables of Use and Dimensional Regulations by District", by adding "<u>Manufactured Home</u>" to the list of approved uses within the Suburban Density Residential (RM-SU) District.

#### **19. AMENDMENT**

Chapter 170 of the Code of the City of Dover, entitled Zoning, is hereby amended by revising Chapter 170-12.A., "Applicability of Tables of Use and Dimensional Regulations by District", by adding "<u>Manufactured Home</u>" to the list of approved uses within the Commercial (C) District.

#### 20. AMENDMENT

Chapter 170 of the Code of the City of Dover, entitled Zoning, is hereby amended by revising Chapter 170-12.A., "Applicability of Tables of Use and Dimensional Regulations by District", by adding "<u>Manufactured Home</u>" to the list of approved uses within the Hospital (H) District.


#### 21. AMENDMENT

Chapter 170 of the Code of the City of Dover, entitled Zoning, is hereby amended by revising Chapter 170-12.A., "Applicability of Tables of Use and Dimensional Regulations by District", by adding "<u>Manufactured Home</u>" to the list of approved uses within the Little Bay Waterfront (LBW) District.

#### 22. AMENDMENT

Chapter 170 of the Code of the City of Dover, entitled Zoning, is hereby amended by revising Chapter 170-12.B., "Applicability of Tables of Use and Dimensional Regulations by District", by revising the Dimensional Regulations Table within the Central Business Mixed Use (CBD-M) District Table of Uses, correct errors within the table as follows:

Principal Building	
Lot Size	N/A
Lot coverage	<del>75% 100%</del> 5 <u>0% min</u>



Ordinance Number: Ordinance Title: Chapter: **O – yyyy.mm.dd -**Updating the Dover Zoning Ordinance 170


Frontage build-out	<del>80% min</del> <u>60% min</u>	
Front primary build-to line	<del>0 ft. min – 0 ft. max</del> <u>5 ft.</u>	
	<u>min - 20 ft. max</u>	
Front secondary build-to line	<del>0 ft. min – 0 ft. max <u>5 ft.</u></del>	
	<u>min - 20 ft. max</u>	
Side setback	10 ft. min, 25 ft. max 5 ft.	
	<u>min - 20 ft. max</u>	
Rear setback	0 ft. min, 25 ft. max 10 ft.	
	<u>min - 20 ft. max</u>	
Outbuilding		
Front setback	Not permitted 20 ft. min	
	<u>+ bldg. setback</u>	
Side setback	Not permitted 5 ft. min	
Rear setback	Not permitted 5 ft. min	
Private Frontages		
Common yard	Not permitted Permitted	
Porch and fence	Not permitted Permitted	
Terrace/lightwell	Not permitted Permitted	
Stoop	Permitted Permitted	
Shopfront/awning	Permitted Permitted	
Gallery	Permitted Not permitted	
Height of Building	• •	
Principal building	<del>5</del> <u>3</u> story max, <del>3</del> <u>2</u> story	
, č	min	
Outbuilding/accessory	Not permitted 2 story	
	max	
	<u></u>	

# 23. AMENDMENT

Chapter 170 of the Code of the City of Dover, entitled Zoning, is hereby amended by revising Chapter 170-12.B., "Applicability of Tables of Use and Dimensional Regulations by District", by revising the Downtown Architectural Standards in the Gateway District (G) Table of Uses, to read as follows:

#### "DOWNTOWN ARCHITECTURAL STANDARDS\*

Preserving and enhancing the architectural tradition, history, and visual appeal of the Gateway District is integral to maintaining the character and identity of our community. Buildings designs and materials along Central Ave should enhance the appearance of Dover, reinforce pedestrian character where appropriate, reflect a consistency found within the sub-district, neighboring buildings, and natural and cultural resources. Building design should also minimize potential aesthetic conflicts between residential and nonresidential uses and between single family and multifamily uses. Architectural Standards are not intended to stifle creativity or variety, but produce designs respectful of place and context. For more information, please see Section 2 of Dover's CBD Architectural Design Guidelines."



Ordinance Number: Ordinance Title: Chapter: **O** – yyyy.mm.dd -Updating the Dover Zoning Ordinance 170

### 24. AMENDMENT

Chapter 170 of the Code of the City of Dover, entitled Zoning, is hereby amended by revising Chapter 170-12.B., "Applicability of Tables of Use and Dimensional Regulations by District", by revising the Streetscape Standards in the Gateway District (G) Table of Uses, to read as follows:


#### **"STREETSCAPE STANDARDS**

Streetscape standards were crafted to ensure streets in mixed use areas of the Gateway district have a relationship with adjacent buildings, accommodate pedestrians and bicyclists, and are compatible with the character of Dover's neighborhoods. All street elements must be consistent with Dover Streetscape and Landscape Standards. For more information on streetscape standards, please see Section 3 of Dover's CBD Architectural Design Guidelines."

#### 25. AMENDMENT

Chapter 170 of the Code of the City of Dover, entitled Zoning, is hereby amended by revising Chapter 170-15.B, "Recreation space and separation between use requirements", by removing subsection B, instead relying on a more comprehensive metric for determining building separation, per NFPA guidelines.

- A. For each bedroom of a multifamily (greater than four dwelling units) residential structure, there shall be provided at least 100 square feet of usable recreation space. Half of this required recreation space shall be provided in such a manner so as to afford active recreational opportunities for children, to include such facilities as swings, sandboxes, slides, play areas, etc. The remainder of the required recreation space shall be provided in such a manner so as to afford passive recreational opportunities for adults, such as sitting areas, outdoor cooking facilities, walkways, etc. The active and passive recreational facilities may be combined or separated as appropriate to the site and to the anticipated occupancy needs of the development.
  - (1) Efficiency apartments shall be counted on the basis of 50 square feet per unit.
  - (2) A payment in lieu of providing the recreation space on site, for an identified recreation area, may be agreed to by the Planning Board.
- B. The minimum distance between any main building and any accessory building not structurally attached to such main building shall be not less than the height of the rear wall of the accessory building comply with any and all applicable regulations as specified in the currently-adopted Fire Code.
- C. No part of a yard or other recreation space required for any building for the purpose of complying with the provisions of this chapter shall be included as part of a yard or other recreation space similarly required for another building.
- D. Nonresidential uses requiring site plan review shall be at least 150 feet from all existing residential structures located within residential zones.



Ordinance Number: Ordinance Title: Chapter: **O** – yyyy.mm.dd -Updating the Dover Zoning Ordinance 170

- E. A continuous and year-round visual buffer of either vegetation or fencing shall separate nonresidential structures or parking areas from existing residential structures located to the rear and side of any proposal.
- F. All screening and setback requirements pursuant to this section shall not be binding in the IT or any mixed-use zoning district. [Amended 7-22-2020 by Ord. No. 2020.07.08-007]
- G. All recreation space requirements pursuant to this section shall not be binding in the CBD–General, TOD and CWD districts.

# 26. Amendment

Chapter 170 of the Code of the City of Dover, entitled Zoning, is hereby amended by revising Chapter 170-19.A, "Non-environmental conditional use permit criteria", by adding a provision to clarify that exceptions granted to new or redeveloped projects for shared parking or driveways, as afforded in Chapter 153, shall also be afforded to any project requiring a non-environmental conditional for a use allowed by CUP in any of the City's zoning districts. The additional provision shall read as follows:

"A. Purpose and intent.


- (1) Where a conditional use permit is being requested for relief by use or standards as allowed by this chapter, the following criteria in Subsection B shall be met.
- (2) Notwithstanding any other language herein, the relief granted in Chapter 153, Site Review Regulations, §17.C., shall apply to any use as defined in §11.B of this chapter."

# 27. AMENDMENT

Chapter 170 of the Code of the City of Dover, entitled Zoning, is hereby amended by revising Chapter 170-23, "Impact fees", by repealing its applicability past the date established by the Planning Board.

# "§ 170-23. Impact fees. [Amended 6-22-2016 by Ord. No. 2016.06.08-010]

- A. Purpose. This section is enacted pursuant to RSA 674:16 and 674:21 and in order to: [Amended 8-22-2018 by Ord. No. 2018.08.08-009]
  - (1) Assist in the implementation of the Master Plan and Capital Improvements Program.
  - (2) Provide adequate public capital facilities necessitated by new development.
  - (3) Assess an equitable share of the cost of public capital facilities to new development.
- B. <u>Applicability.</u> This section shall only apply to site plan approvals which were made prior to September 24, 2024. Projects that had verbiage about possible impact fee policy in their condition of approval, projects that received approval or reapproval in calendar year 2024, or projects submitted since September 24, 2024 are not required to meet this section. However, if



Ordinance Number: Ordinance Title: Chapter:

**O** – **yyyy.mm.dd** -Updating the Dover Zoning Ordinance 170

impact fees have been paid for any project prior to the September 24, 2024 date, they are not to be voided or reimbursed unless the proposed development has been reduced or voided.

C. Authority.

(1) Impact fees may be assessed to new development to compensate the City of Dover and the School District for the proportional share of capital facilities generated by new development in the City of Dover. Any person who seeks approval for new development may be required to pay an impact fee in the manner set forth herein.

(2) The Planning Board may, as a condition of approval of any subdivision, site plan, or change of use, and when consistent with applicable Board regulations, require an applicant to pay an exaction for off-site improvements necessitated by the development.


(3) Nothing in this section shall be construed to limit the existing authority of the Planning Board to disapprove proposed development which is scattered or premature, or which would require an excessive expenditure of public funds, or which would otherwise violate applicable ordinances and regulations. Nothing in this section shall be construed to limit the Planning Board's authority to require off-site work to be performed by the applicant, in lieu of paying an exaction for off-site improvements, or the Board's authority to impose other types of conditions of approval. Nothing in this section shall be construed to affect types of fees governed by other statutes, ordinances or regulations.

D. Assessment methodology.

(1) Proportionality. The amount of the impact fee shall be calculated by the Planning Board to be a proportional share of municipal capital improvement costs which is reasonably related to the capital needs created by the development, and to the benefits accruing to the development from the capital improvements financed by the fee. The Planning Board may prepare, adopt, or amend studies or reports that are consistent with the above standards and which define a methodology for impact fee assessment for public capital facilities and impact fee assessment schedules therefor.

(2) Existing deficiencies. Upgrading of existing facilities and structures, the need for which is not created by new development, shall not be paid for by impact fees. (3) In the case of new development created by conversion or modification of an existing use, the impact fee shall be based upon the net positive increase in the impact fee assessed for the new use as compared to the highest impact fee that was or would have been assessed for the previous use in existence on or after the effective date of this chapter. **[Added 8-22-2018 by Ord. No. 2018.08.08-009]** 


- E. Administration.
  - (1) Accounting. In accord with RSA 673:16, II, and 674:21, V(c), impact fees shall be accounted for separately, shall be segregated from the City's general fund, may be spent upon order of the City Council, and shall be used solely for the capital improvements for which they were collected, or to recoup the cost of capital improvements made in anticipation of the needs which the fee was collected to meet. In the event that bonds or similar debt instruments



Ordinance Number: Ordinance Title: Chapter: **O – yyyy.mm.dd -**Updating the Dover Zoning Ordinance 170

have been or will be issued by the City of Dover or the Dover School District for the funding of capital improvements that are the subject of impact fee assessment, impact fees from the appropriate related capital facility impact fee accounts may be applied to pay debt service on such bonds or similar debt instruments.

- (2) Assessment and collection.
  - (a) Where subdivision or site plan approval is required for new development, impact fees shall be assessed at the time of Planning Board approval of a subdivision plat or site plan. The amount of such assessment shall be applicable to subsequent building construction within the approved subdivision or site plan for a period of five years from the date of Planning Board approval. Once this five-year period has expired, remaining construction for which no building permit has been obtained shall be subject to the adopted fee schedule in force at the time the building permit application is made. [Amended 8-22-2018 by Ord. No. 2018.08.08-009]
  - (b) With the exception of those plats and site plans meeting the conditions in Subsection D(2)(a) above, and when no other Planning Board approval is required or has been made prior to the adoption or amendment of this section, impact fees shall be assessed upon the issuance of a building permit. In such cases, the impact fee schedule in force at the time of the building permit application shall apply.
  - (c) Impact fees will be collected prior to or at the time of issuance of a certificate of occupancy, unless the Planning Board establishes an alternate, mutually acceptable schedule of payment of impact fees imposed on an assessed property. If an alternate schedule of payment is established, the Planning Board may require security, in the form of a cash bond, letter of credit, or performance bond, so as to guarantee future payment of impact fees. In no case will an impact fee payment be allowed to be made after the issuance of a certificate of occupancy. [Amended 8-22-2018 by Ord. No. 2018.08.08-009]
- (3) Security. In the interim between assessment and collection, the Building Inspector may require developers to post bonds, issue letters of credit, accept liens, or otherwise provide suitable measures of security so as to guarantee future payment of assessed impact fees.
- (4) Refund of fees paid. The current owner of record of property for which an impact fee has been paid shall be entitled to a refund of that fee, plus accrued interest, under the following circumstances:
  - (a) When either the full or partial portion of the impact fee, whichever is applicable, has not been encumbered or legally bound to be spent for the purpose for which it was collected within a period of six years from the date of the full and final payment of the fee; or
  - (b) When the City of Dover or, in the case of school impact fees, the Dover School District, has failed, within the period of six years from the date of the full and final payment of such fee, to appropriate its proportionate non-impact-fee share of related capital improvement
- F. Appeals.



Ordinance Number: Ordinance Title: Chapter: **O** – yyyy.mm.dd -Updating the Dover Zoning Ordinance 170

- (1) A party aggrieved by a decision made by the Building Inspector regarding the assessment or collection of impact fees authorized by this section may appeal such decision to the Planning Board.
- (2) In accord with RSA 676:5, III, appeals of the decision of the Planning Board in administering this section may be made to Superior Court, as provided in RSA 676:5, III, and 677:15.
- G. Waivers. The Planning Board may grant full or partial waivers of impact fees where the Planning Board finds that one or more of the following criteria are met with respect to the particular public capital facilities for which impact fees are normally assessed: [Amended 8-22-2018 by Ord. No. 2018.08.08-009; 7-22-2020 by Ord. No. 2020.07.08-006]
  - (1) The Planning Board may agree to waive all or part of an impact fee assessment and accept in lieu of a cash payment a proposed contribution of real property or facility improvements of equivalent value and utility to the public. Prior to acting on a request for a waiver of impact fees under this provision that would involve a contribution of real property or the construction of capital facilities, the Planning Board shall submit a copy of the waiver request to the City Council for its review and consent prior to its acceptance of the proposed contribution. The value of contributions or improvements shall be credited only toward facilities of like kind and may not be credited to other categories of impact fee assessment. The applicant shall pay all costs incurred by the City for the review of such proposal, including consultant and counsel fees.

#### 28. AMENDMENT

Chapter 170 of the Code of the City of Dover, entitled Zoning, is hereby amended by revising Chapter 170-24.B, "Accessory dwelling units", by revising the ordinance to read as follows:

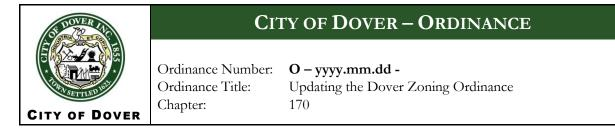
"B. Exterior alterations, enlargements, or extensions of the single-family dwelling or detached accessory structure are permitted in order to accommodate the accessory dwelling unit. However, no such change is permitted which would alter the appearance of the single-family dwelling to look like a duplex or any other multifamily structure (i.e., the house should not look like it was designed to occupy more than one family). The construction of any accessways into the house and/or detached garage structure which are required for access to the accessory dwelling unit shall be located to the side or rear of the building whenever possible."

#### 29. AMENDMENT

Chapter 170 of the Code of the City of Dover, entitled Zoning, is hereby amended by revising Chapter 170-24.C, "Accessory dwelling units", by revising the ordinance to read as follows:

"C. An ADU shall have an area of no less than 300 square feet and no greater than 800 <u>950</u> square feet. If located in a detached accessory structure, the accessory dwelling unit may be located on either floor of the structure."

#### **30. AMENDMENT**



Chapter 170 of the Code of the City of Dover, entitled Zoning, is hereby amended by revising Chapter 170-50.B, "Sign review and regulations", by revising the ordinance to read as follows:

"B. Permit required. No sign, other than a residential nameplate or a sign exempted from the permitting requirements of this section as described herein, shall be erected or placed in the City of Dover without a sign permit. Said permit shall be issued by the Zoning Administrator, provided that the sign meets all the regulations of this section, after the submission of an application and a set of plans to an appropriate scale, showing site location, dimensions <u>of any newly proposed and existing sign on the premises</u>, method of illumination, if any, and types of materials to be used in construction. Replacement of existing signs and support structures, where the area, location or materials are being altered, shall require a permit, and such replacement shall conform to the regulations of this section."

### 31. AMENDMENT

Chapter 170 of the Code of the City of Dover, entitled Zoning, is hereby amended by revising Chapter 170-50.O(1)(a)[2], "Sign review and regulations", by revising the ordinance to read as follows:

"[2] The temporary sign shall be limited to 24 square feet in size and shall not be placed in such a manner so as to create a traffic or safety hazard. Banner-type temporary signs are permitted only in the C Zoning District, with the exception of grand opening signs."

#### 32. AMENDMENT

Chapter 170 of the Code of the City of Dover, entitled Zoning, is hereby amended by revising Chapter 170-50, "Sign review and regulations", by eliminating irrelevant footnotes in reference to signage diagrams, eight (8) in total.

"Editor's Note: See Figures 8 and 9 of the Sign Diagrams, Part II, included as an attachment to this chapter."


#### 33. AMENDMENT

Chapter 170 of the Code of the City of Dover, entitled Zoning, is hereby amended by revising Chapter 170-53.D, "Nonconforming structures" to create a more equitable application of the relief afforded in this section, by revising the ordinance to read as follows:

"D. Additions to nonconforming single-family structures that were made nonconforming by a zoning amendment that changed the front, side or rear setback requirements shall be permitted within the front, side or rear setback areas, provided that the addition is no closer to the lot line than the existing nonconforming structure, and no closer than 10 feet to the lot line, or is no closer than six (6) feet from the lot line, whichever is greater."

#### 34. AMENDMENT

Chapter 170 of the Code of the City of Dover, entitled Zoning, is hereby amended by revising Chapter 170-56, "Applicability", by revising the ordinance to read as follows:



Ordinance Number: Ordinance Title: Chapter: **O** – yyyy.mm.dd -Updating the Dover Zoning Ordinance 170

"The following conditions shall apply to all parking and loading spaces provided in conformance with this chapter:

- A. Conformity with the Site Review Regulations, Chapter 153, §§ 153-14 and 153-17, site development criteria, as deemed necessary by the Director of Planning and Community Development.
- B. Where parking spaces are provided for nonresidential structures and this parking area adjoins a residential use, suitable screening at least seven feet in height shall be provided and maintained.
- C. In the Central Business District (CBD) and Cochecho Waterfront District (CWD), municipal parking facilities may be substituted for the requirements of this section.
- D. Parking spaces for nonresidential uses and multifamily dwellings shall have independent access to an aisle or driveway and be accessible year-round.

### 35. AMENDMENT


Chapter 170 of the Code of the City of Dover, entitled Zoning, is hereby amended by revising Chapter 170-60.E, "Amendment procedure" by removing an erroneous reference to newspaper fees, which are not applicable to the amendment process. The updated language reads as follows:

"E. Submission requirements for petitioned amendments. A petitioned amendment proposal shall be accompanied by maps, data and narrative information describing the location, nature and purpose of the proposed amendment, as follows:

- (1) A properly drafted ordinance containing the amendment in a form meeting the requirements of the City Clerk;
- (2) A statement of the purposes and intent of the proposed amendment; City of Dover, NH
- (3) A statement of the impact of the proposed amendment on the City's economy, environment, municipal services, municipal facilities and neighborhoods;
- (4) map showing the existing zoning districts and the amendments to these districts as proposed in the amendment, if applicable;
- (5) The names, addresses, and telephone numbers of those submitting the petition and of any agents or representatives of the same;
- (6) A list and address labels including the name, address, and Tax Map number of each property owner of the area proposed for rezoning and each property owner within 100 feet of the subject area. The list shall be current within 10 days of submittal; and
- (7) A nonrefundable fee as contained within the Fee Schedule to cover the cost of the newspaper notice, and a nonrefundable fee as contained within the Fee Schedule per landowner and abutter required to be notified per Subsection D(2)."

#### **36.** Amendment

Chapter 170 of the Code of the City of Dover, entitled Zoning, is hereby amended by revising Chapter 170-60.G, "Amendment procedure" by removing an erroneous reference to newspaper fees, which are not applicable to the amendment process. The updated language reads as follows:



Ordinance Number: Ordinance Title: Chapter:

**O** – yyyy.mm.dd -Updating the Dover Zoning Ordinance 170

- "G. City Council action on proposed amendments.
- (1) Setting a hearing date. Upon receipt of the Planning Board's report and recommendations on the proposed amendment, or upon the expiration of the sixty-day study period, the City Council shall establish a date for a public hearing and shall further publish and post a notice of such hearing as specified in Subsection D.
- (2) Waiver of notice. In the event that the proposed amendment is comprehensive in nature, the aforementioned provisions requiring notice by first class mail to individual landowners and abutters may be waived by a majority vote of the full City Council, with respect to the public hearing to be held before it. An amendment shall be deemed to be comprehensive in nature if it affects more than one of the zoning districts established by § 170-7 of this chapter. Under no circumstances may the provisions for publication of notice in a newspaper or posting of public City of Dover, NH notice contained in Subsection D(1) of this section be waived.
- (3) Action on the proposed amendment. After holding the duly noticed public hearing on a proposed amendment, the City Council shall approve or disapprove the amendment. The City Council shall not have the right to overrule the Planning Board recommendations unless by a vote of not less than 2/3 of its membership present and voting.
- (4) Protest petition. If a valid protest petition, in accordance with RSA 675:5, has been filed against a proposed amendment, a favorable vote of 2/3 of the City Council members present shall be required.

# **37. TAKES EFFECT**

This ordinance shall take effect upon passage and publication of notice as required by RSA 47:18.


# AUTHORIZATION

Approved as to Funding:	Daniel R. Lynch Finance Director	Sponsored by:	TBD
Approved as to Legal Form and Compliance:	Jennifer Perez Acting City Attorney		
Recorded by:	Jerrica Vansylyvong- Bizier City Clerk		

#### **DOCUMENT HISTORY:**

First Reading Date:	Public Hearing Date:	
Approved Date:	Effective Date:	

Document Created by: Planning Department Document Posted on: XX-XX-2025



Ordinance Number: **O** – **yyyy.mm.dd** -Ordinance Title: Chapter:

Updating the Dover Zoning Ordinance 170

### **DOCUMENT ACTIONS:**

VOTING RECORD		
Date of Vote:	YES	NO
Mayor, Robert Carrier		
Deputy Mayor Dennis Shanahan, Ward 5		
Councilor April Richer, Ward 1		
Councilor, Robert Warach, Ward 2		
Councilor Anthony Retrosi, Ward 3		
Councilor Debra Hacket, Ward 4		
Councilor Fergus Cullen, Ward 6		
Councilor Lindsey Williams, At Large		
Councilor Linea Nemeth, At Large		
Total Votes:		
Resolution does   does not pass.		