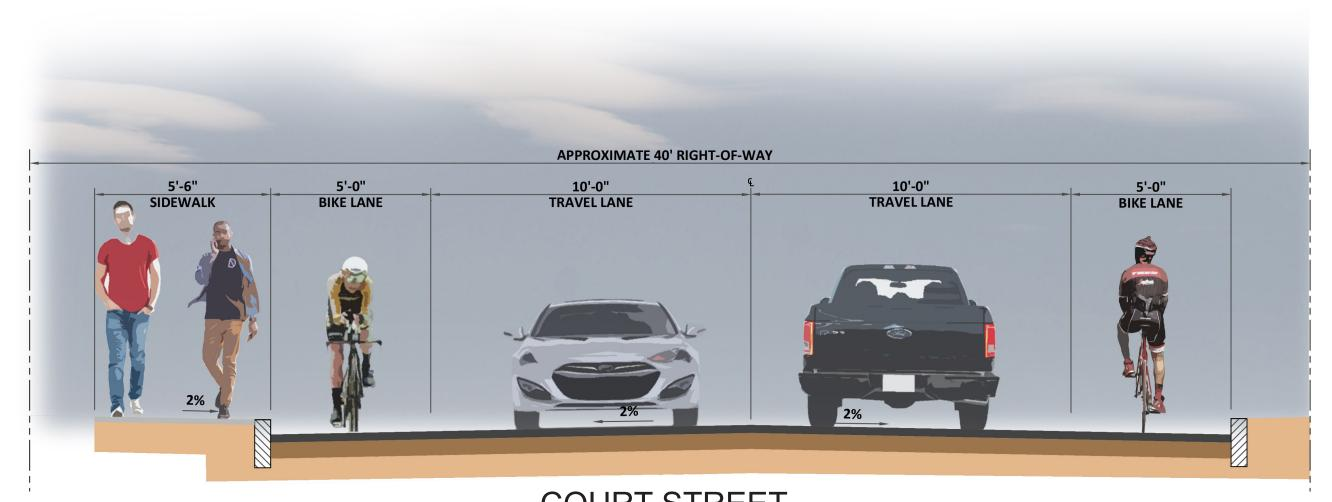


CENTRAL AVENUE TO BOYLE STREET



COURT STREET
BOYLE STREET TO UNION STREET



COURT AND UNION STREET
RECONSTRUCTION PROJECT
DOVER, NEW HAMPSHIRE

COURT STREET OPTION 1 - FIGURE 1

PROPOSED SIDEWALK

PROPOSED GREENSPACE

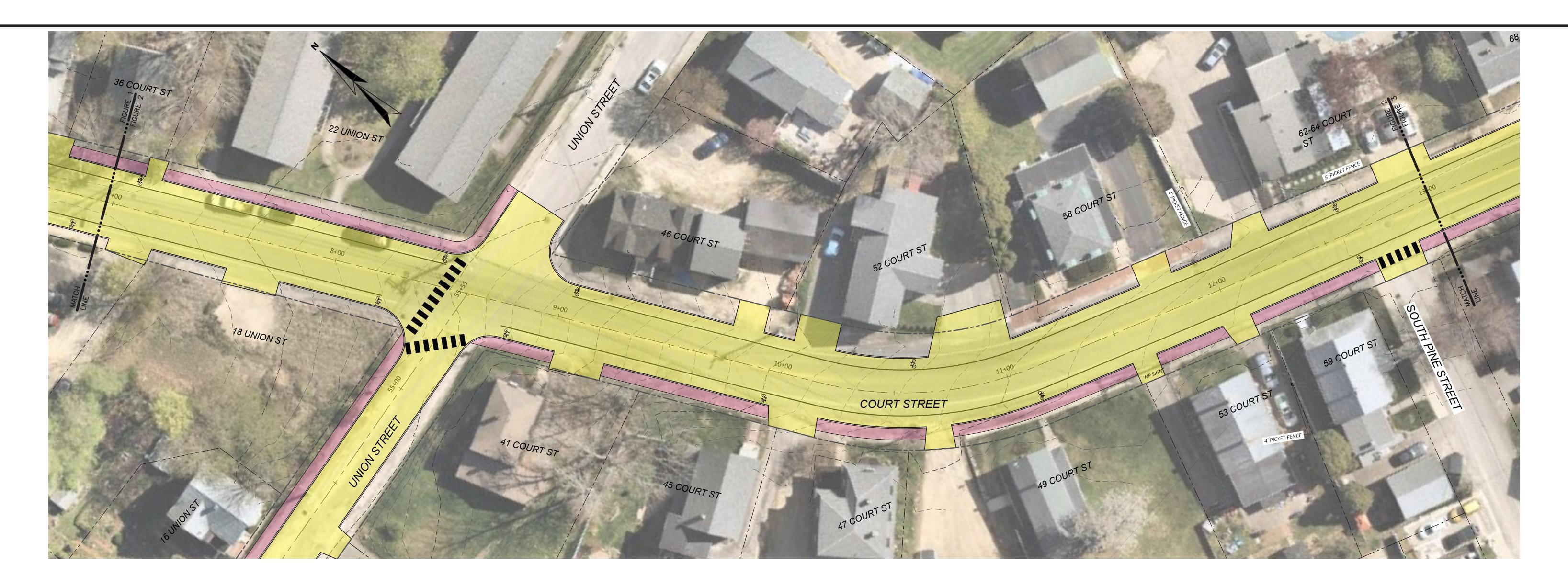
GRAPHIC SCALE

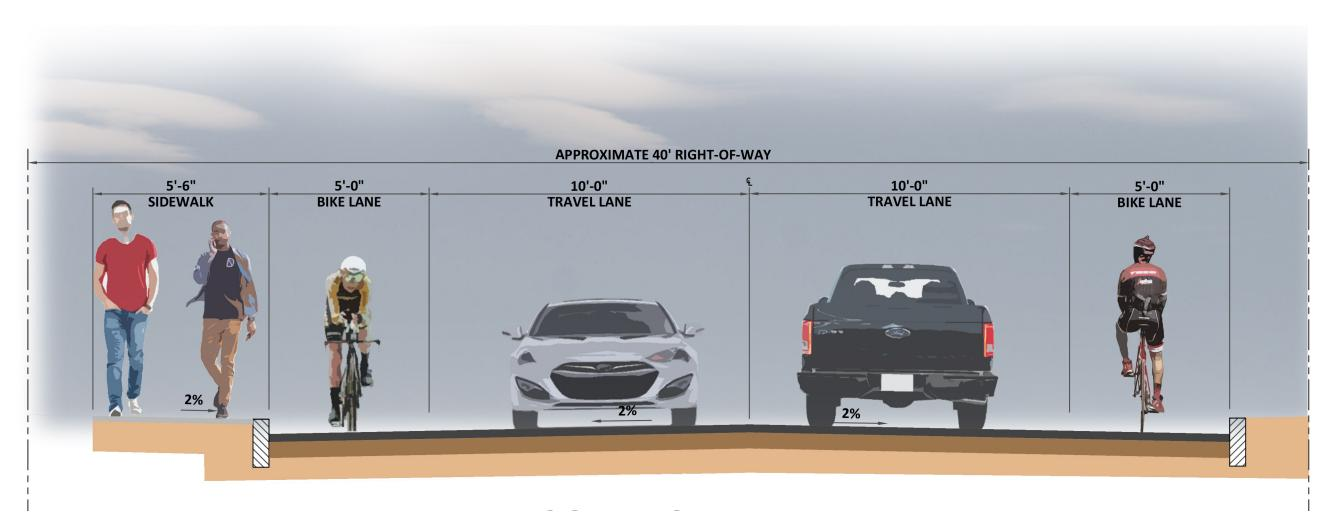
15 30 60 90

(IN FEET)
1 inch = 30 ft.

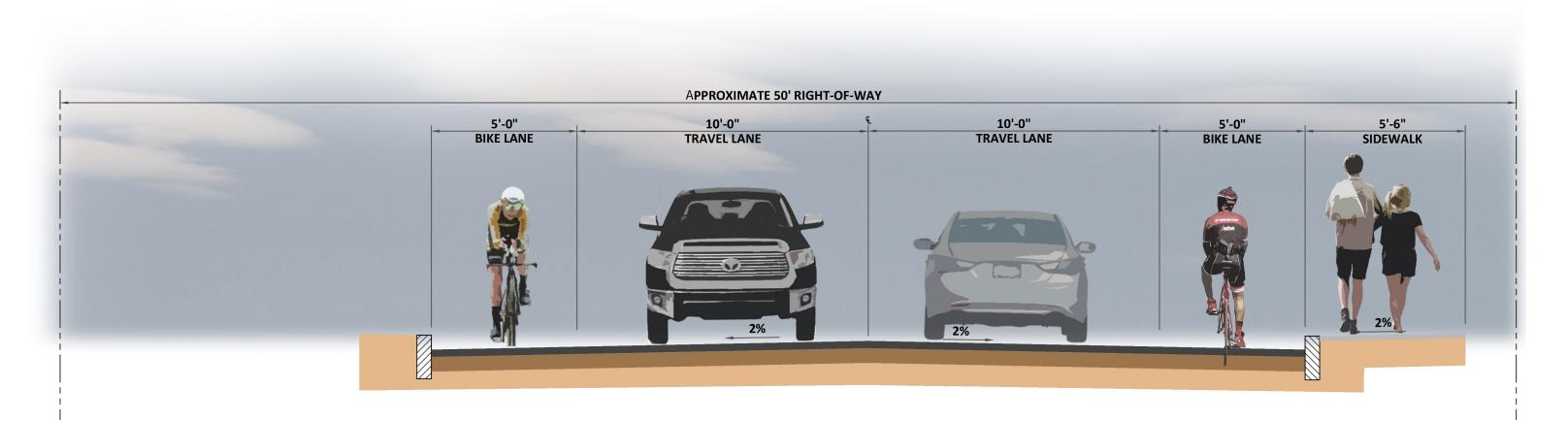
JULY 2022

LEGEND



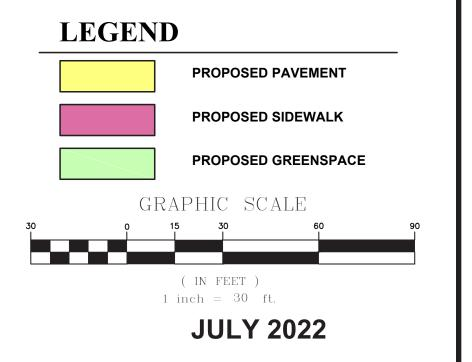


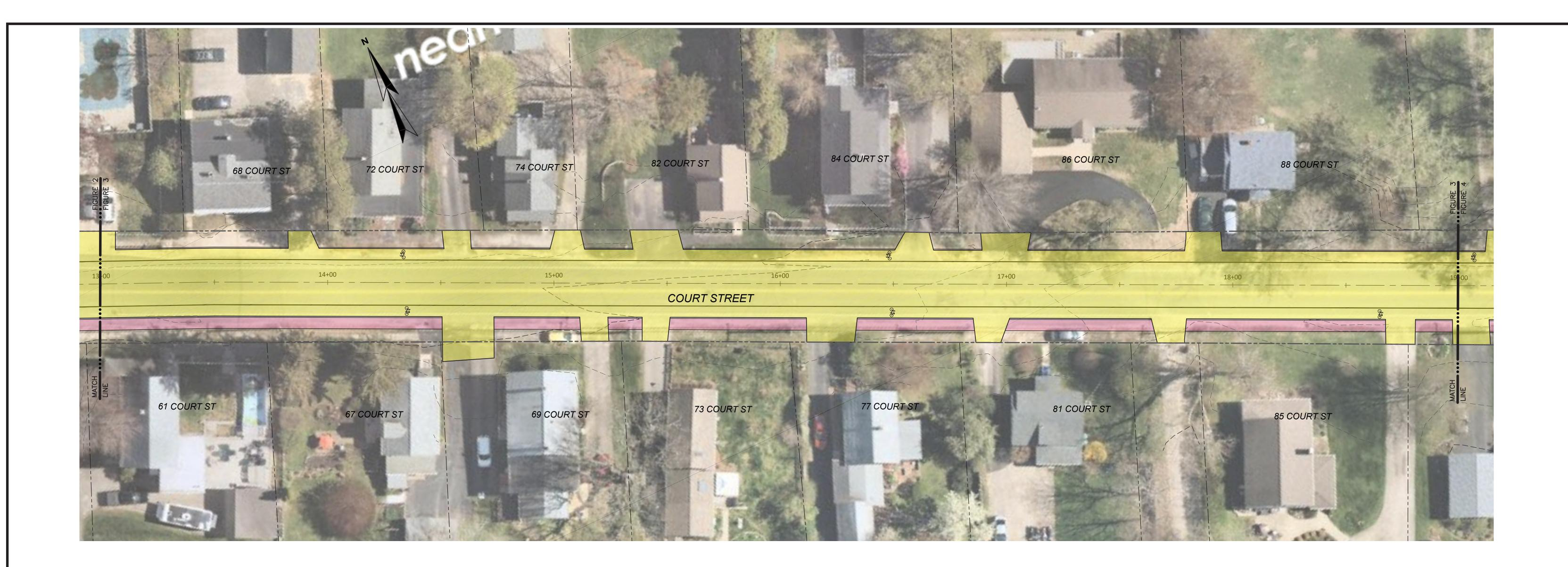
COURT STREET
BOYLE STREET TO UNION STREET

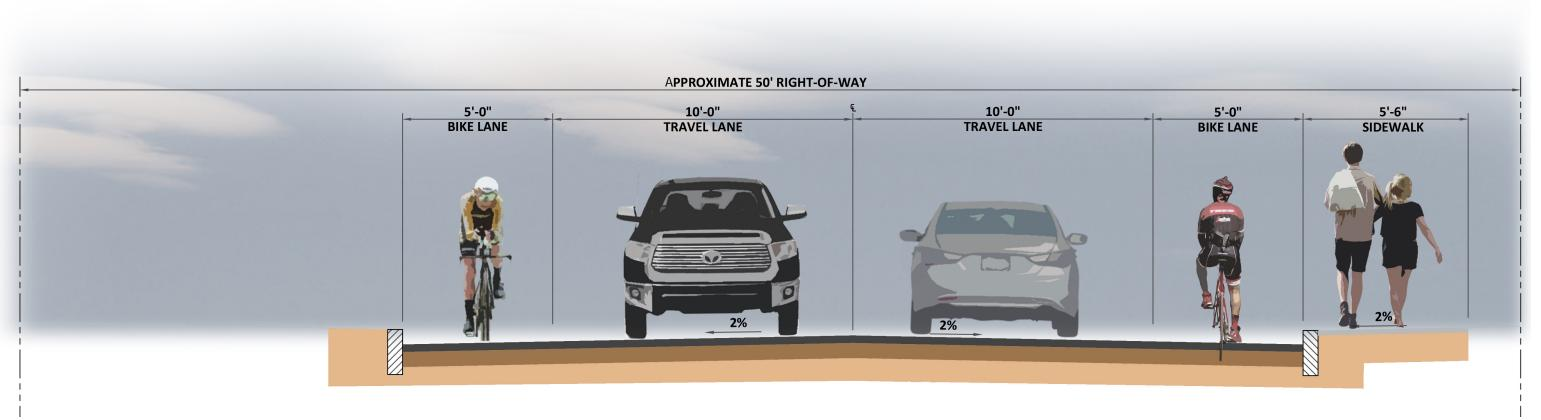


COURT STREET
UNION STREET TO HUBBARD ROAD



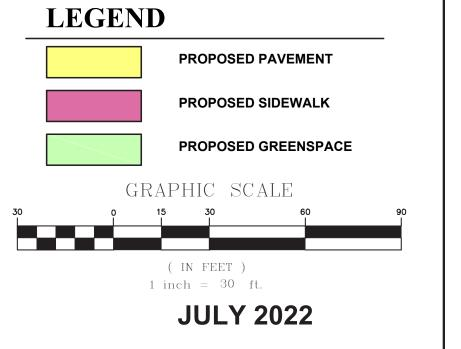


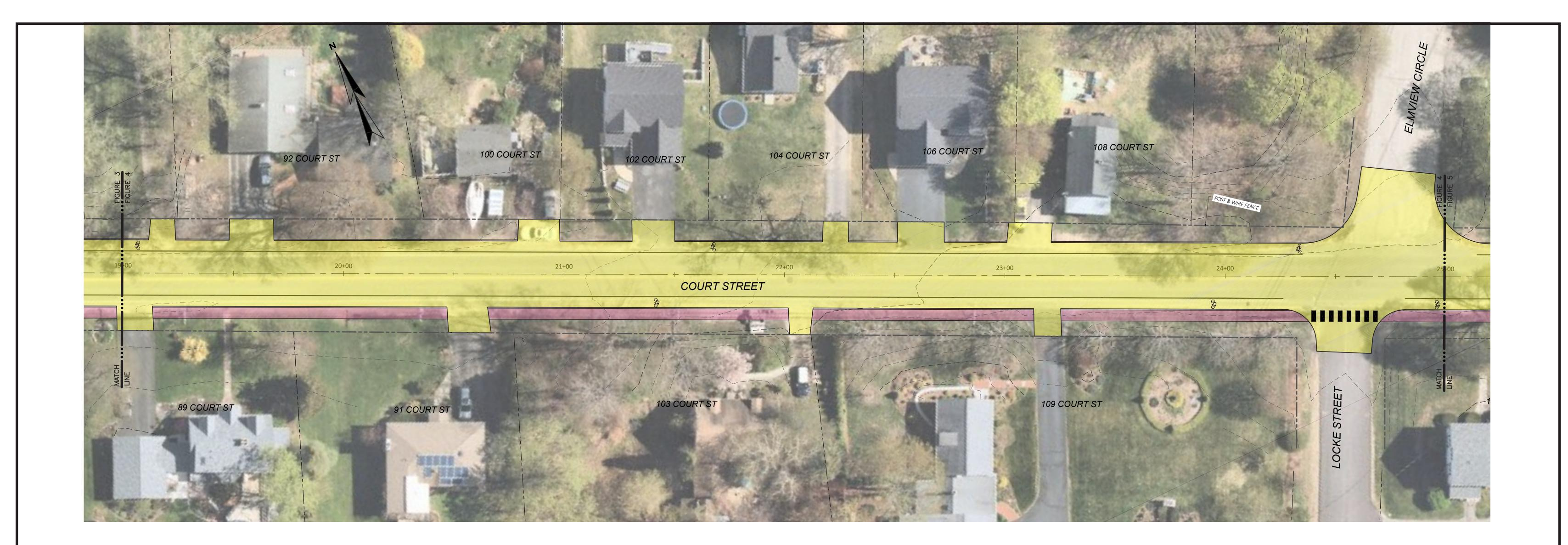


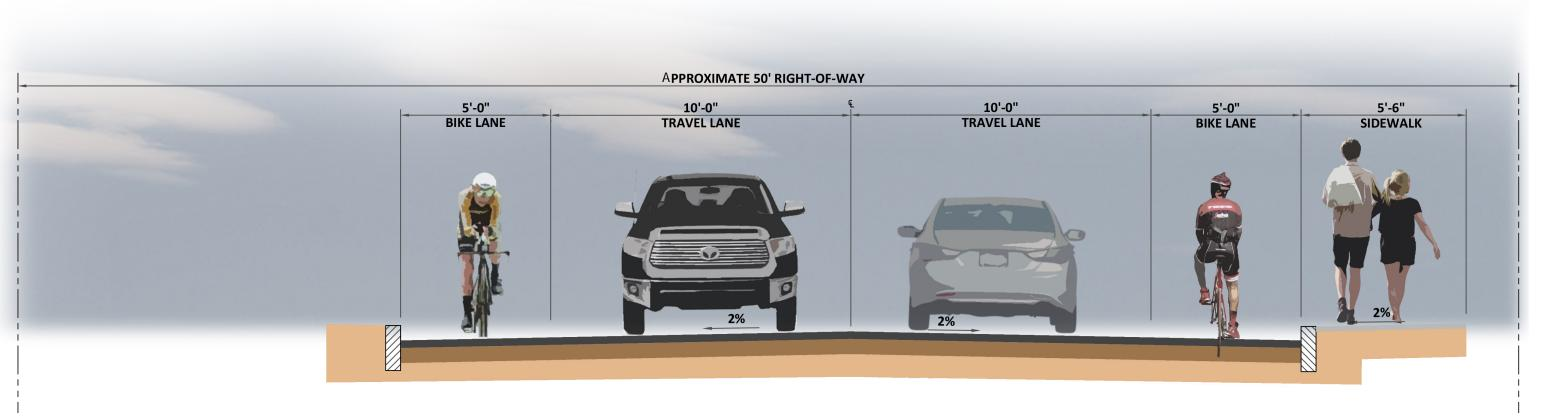


COURT STREET UNION STREET TO HUBBARD ROAD



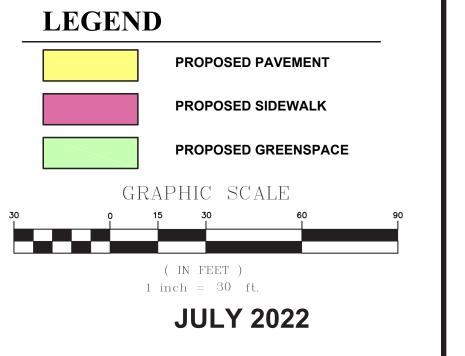


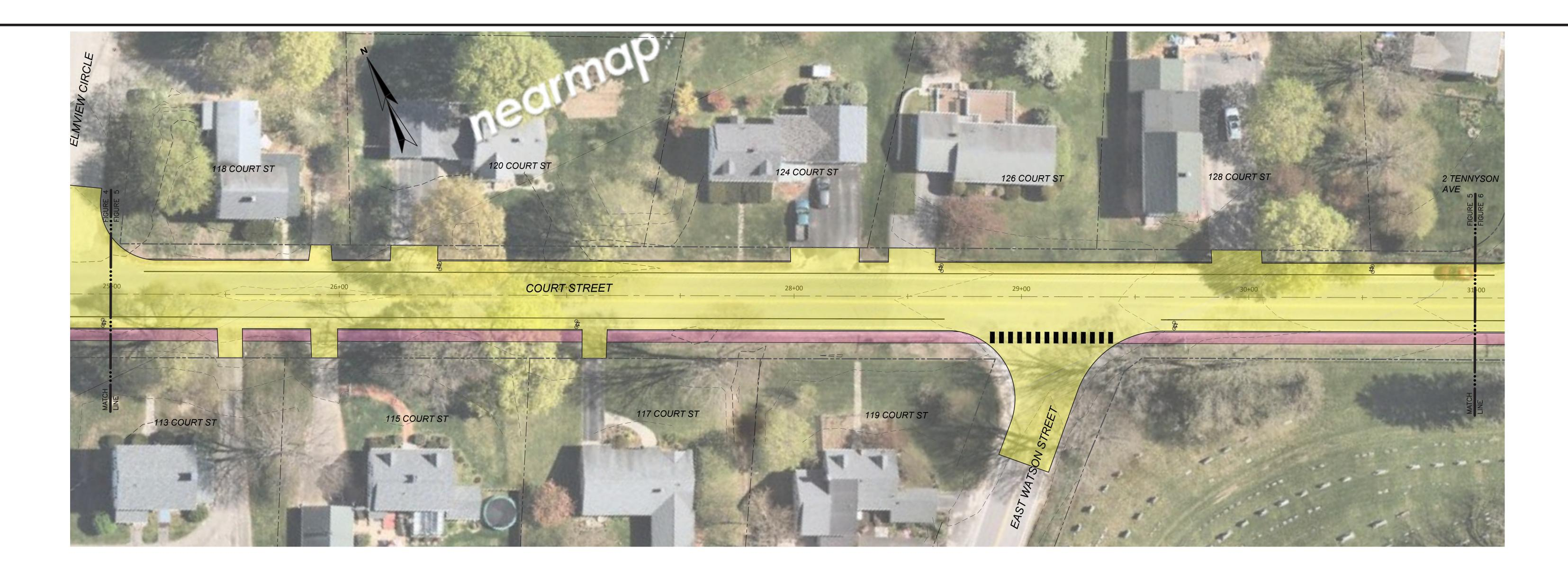


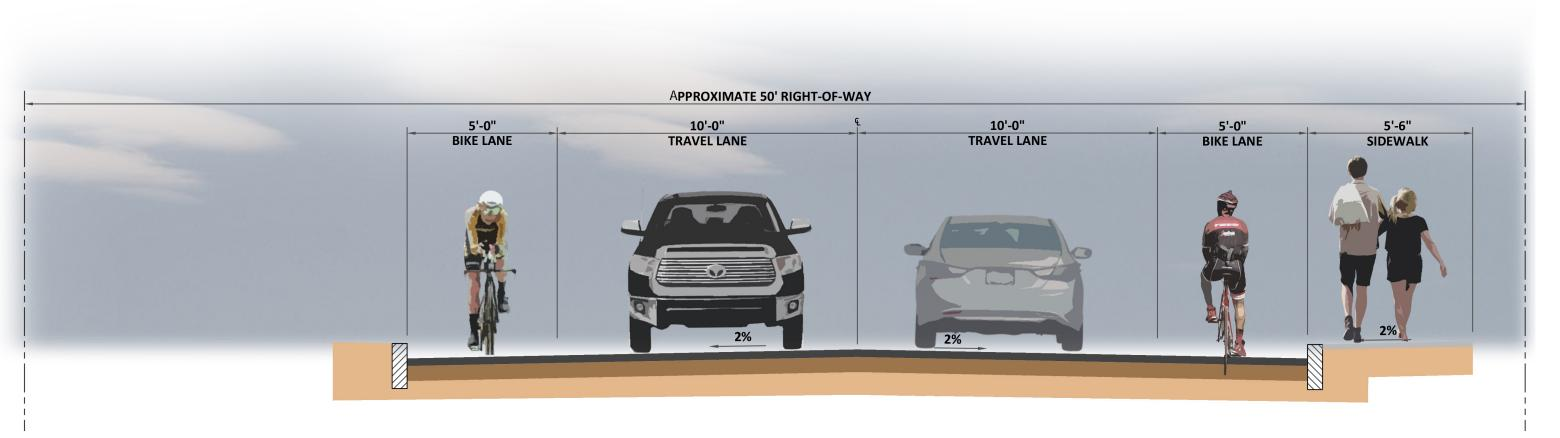


COURT STREET
UNION STREET TO HUBBARD ROAD



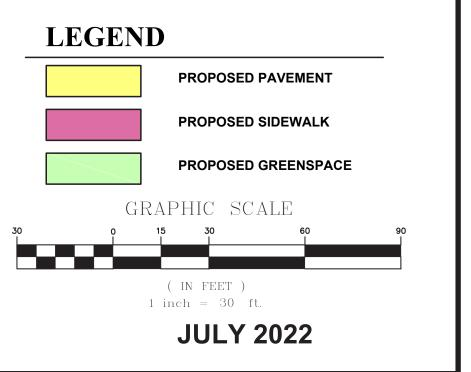




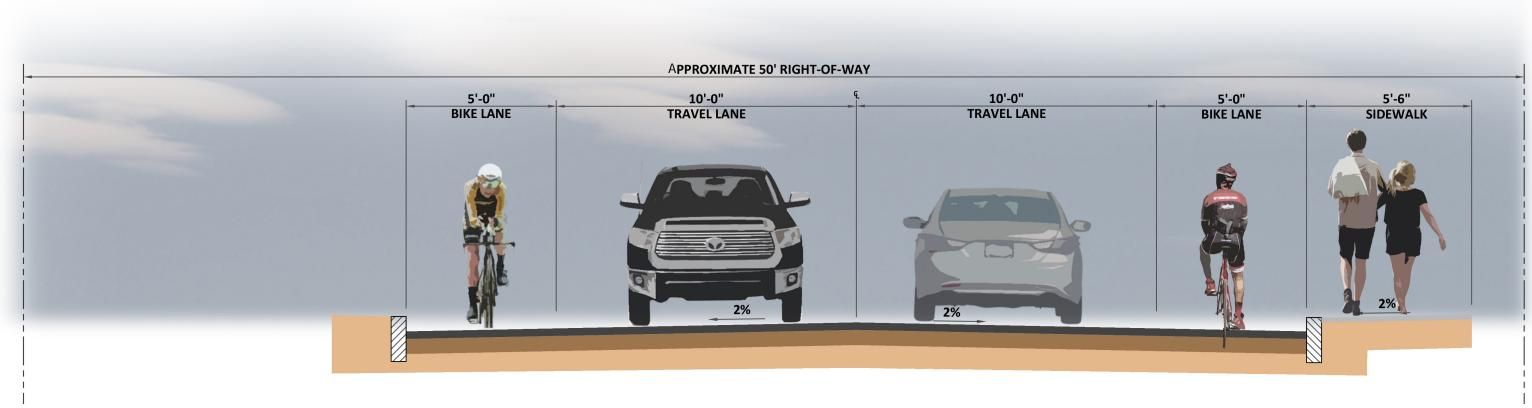


COURT STREET
UNION STREET TO HUBBARD ROAD



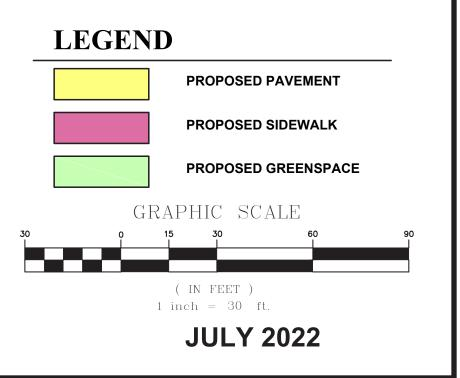


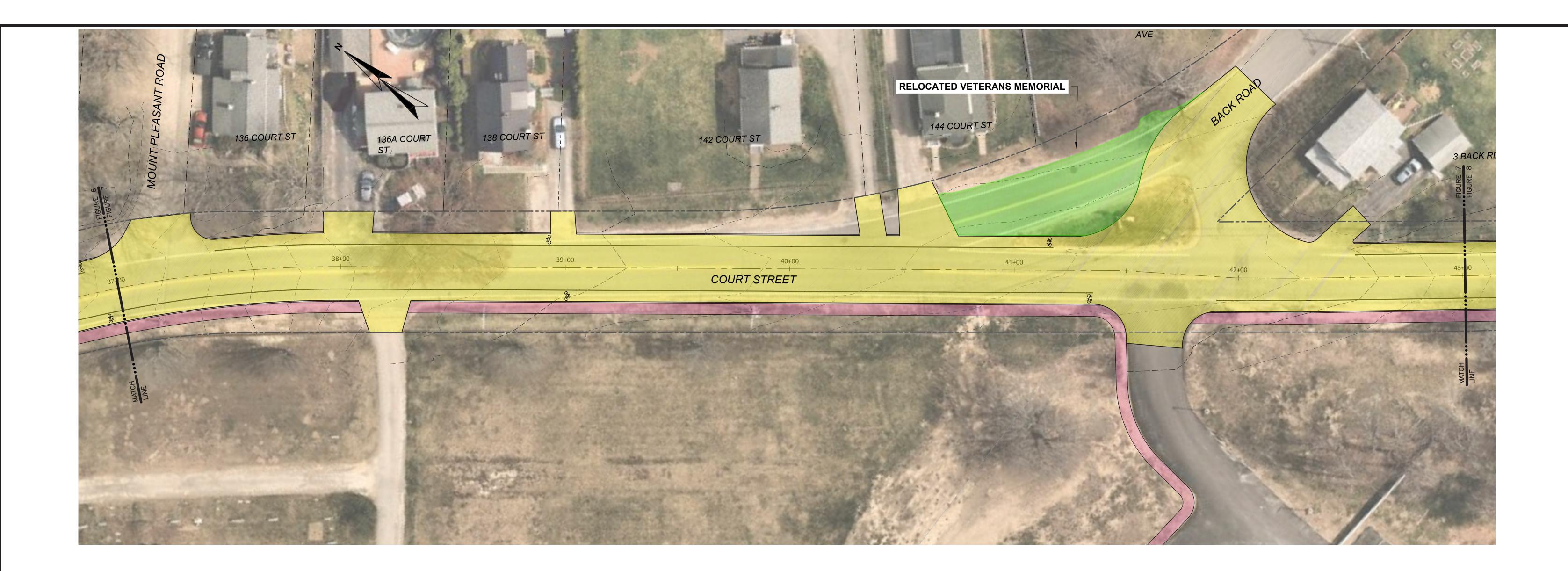


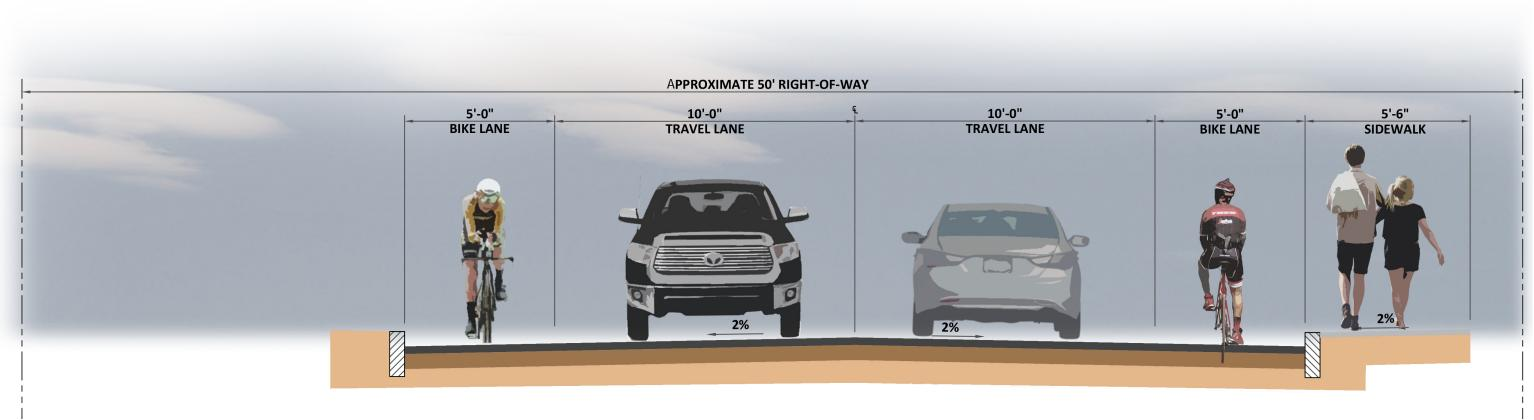


COURT STREET UNION STREET TO HUBBARD ROAD



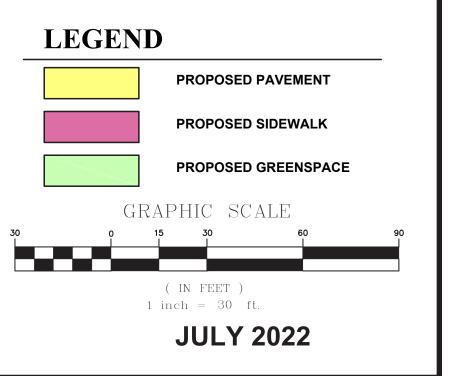




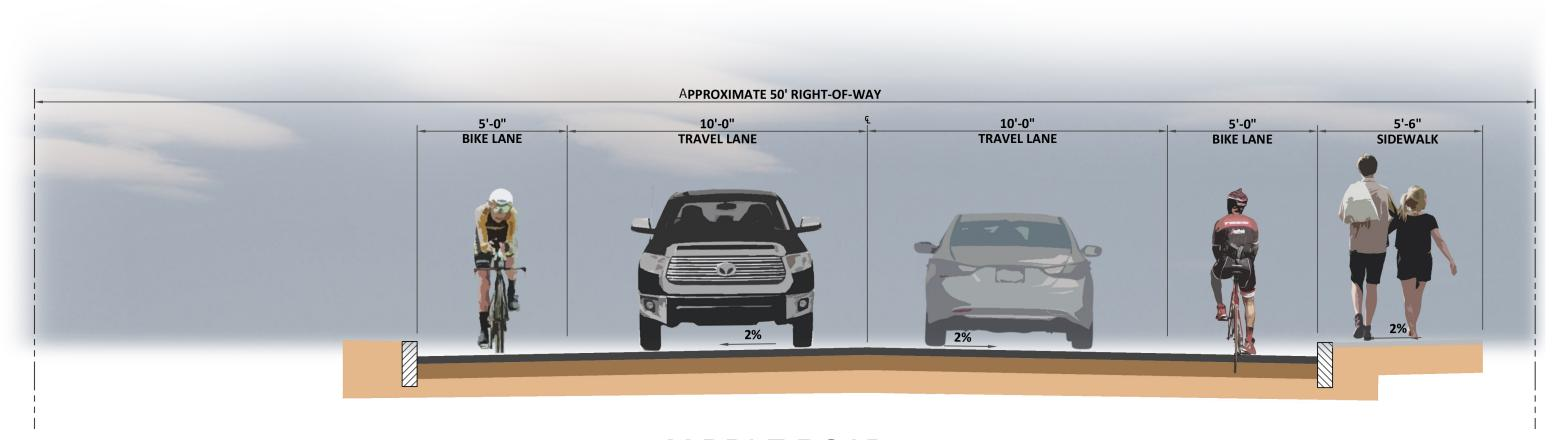


COURT STREET UNION STREET TO HUBBARD ROAD









MIDDLE ROAD



